

1. From east bank of Bethany Reservoir looking northwest.



2. From westbound I-580 looking southwest.





3. From Patterson Pass Road looking east.



4. Midway Substation from Patterson Pass Road looking east.



Graphics ... 00323.08 (7-18-2013)

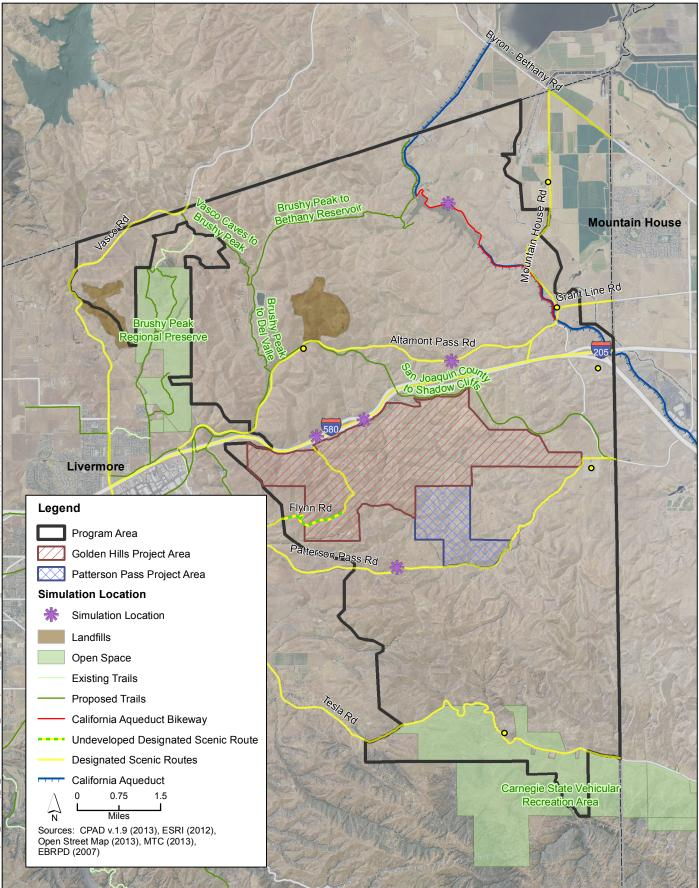





Figure 3.1-2 Visual Resources in the Program Area






<image>



Figure 3.1-3 Existing and Simulated Views from Bethany Reservoir























0323.08 (1-13-

Figure 3.1-6 Existing and Simulated Views of Patterson Pass Project Area









Figure 3.1-7 Existing and Simulated Views from Altamont Pass Road